## **ON THE ALLEGED "ROMAN ROAD FROM LOWER MOLDAVIA"\***

Abstract: We shall analyse herein a few elements that do not support the existence of a road on the Barboşi - Poiana - Breţcu route, as Pârvan assumed over one century ago. We shall discuss a few aspects referring to the site at Barbosi, some finds in the fort at Bretcu and make a few notes on the diffusion of import goods on Siret river course.

Keywords: Road, frontiers, Danube, Siret, Moesia Inferior, Dacia

le shall analyse herein a hypothesis expressed over a century ago by Vasile Pârvan, which has thus become a true historical paradigm regarding the Roman road crossing southern Moldova on the Barbosi – Poiana - Bretcu route (Pl. I.1). Above author mapped a road joining the province of Moesia Inferior to Dacia, starting with the crossing point by a supposed ford of the Danube in the Galați - Barboși area (making junction with a road coming from *Dinogetia*), following the Siret river course up to Poiana (Piroboridava?) and further through the pass of Oituz, to Breţcu (Dacia Inferior). On this occasion, finds in three important sites located along this access route, namely Poiana, Şendreni and Barboşi, were analysed. Arguments in favour of an existent road there consisted in the identification of many civil settlements scattered along it<sup>2</sup>. The road would have been the most important communication way by land of the Roman period ensuring the connection between the intra-Carpathian area and the Black Sea. In many studies, this route was suggested as representing the northern border of the area entered under the control of the province of Moesia Inferior between Trajan's Dacian campaigns and early Hadrian's reign.

Our aim herein is to detail a few elements that do not support the existence of a road on the route imagined by Pârvan. We shall discuss a few aspects regarding the site at Barboşi, some finds in the fort at Breţcu and make a few notes on the diffusion of imported products along the Siret River course.

**1.** We shall start by discussing Barbosi, a site lying by the confluence of the Siret and Danube. Its early recording in the specialized literature, the substance of its historiographical significance as a "bridgehead" of Romanity in southern Moldova or a Roman territorium left of the Danube, were elements which drew the attention of the researchers to study these issues on many occasions<sup>2</sup>. The Traian-Tulucești vallum was deemed the limit of a

## **Ovidiu Tentea**

National Museum of Romanian History ovidiu.tentea@gmail.com

DOI: 0.14795/j.v3i1.152 ISSN 2360 - 266X ISSN-L 2360 - 266X

This paper was funded by Ministry of National Education within the framework of programme CNCS - UEFISCDI, no. PN-II-ID-PCE-2012-4-0210.

<sup>&</sup>lt;sup>2</sup> PÂRVAN 1913, 118, Fig. 13. The *vallum* between Siret and Prut rivers and the places at Ploscuţeni and Stoicani, known in the specialty literature as Valul lui Athanaric (the vallum of Athanaric)

territorium that would have belonged to certain communities of no municipal status, a fact supported by the indication q(uin)q(uennalis) ... ex de(creto) or(dinis) in the text of the altar discovered in 1911 at Şendreni<sup>3</sup>.

The location of the fort at Barboşi during the Principate is still open to debate. The place where the Roman garrison, comprising vexillations of various military units, was situated is still unclear, although theories on its positioning vary around the promontory of Tirighina<sup>4</sup> (Pl. I.2). A functional Roman fortification at such location would be possible only starting with the edge of the plateau, yet northwards, near the road. The map published by Pârvan marks ancient *valli* in the north of the promontory of Tirighina (Pl. 2.3)<sup>5</sup>. They might have belonged to either a military or civil fortification, while subsequent to their removal, might have been overlapped by the necropolis stretching along the road. We supported the theory of the extension of the necropolis in certain areas of the site in another paper<sup>6</sup>.

The role of this area was remarkably interpreted by Pârvan as *emporium*. Thus accordingly, a very important  $^7$  port and an equally important entrepreneurial area functioned there, merchandise being river-borne, was distributed from there to the entire area of Siret River basin. This explains the development of the important dava / emporia at Poiana, Brad or Răcătău.

We took a closer look at the site at Barboşi starting with the archaeological research carried out in 2004 in its eastern extremity, an area named after the Galați quarter "Dunărea". There were uncovered many graves and barrows part of the "largest Roman necropolis from Moldova". Following the

would have been erected in order to reinforce this road (PÂRVAN 1913, 120). SĂULESCU 1991; PÂRVAN 1913, 14-27; DORUŢIU-BOILĂ 1972, 55-58; SANIE 1981, 75-111; PETCULESCU 1982, 249-253; CROITORU 2004, 80-90, 115-124; ŢENTEA 2007, 217–225; ŢENTEA/OLTEAN 2009, 1515-1524. ISM V 296: (Her]cu{li] / Victori / L. lul(ius) Iulia / nus qui et / Rundaeio / q(uin )q(uennalis) / ex vota po / (s]uit l(ocus) d(atus) ex de(creto) or(dinis). No traces of significant Roman buildings were identified, but only scattered pottery fragments - GOSTAR 1962, 505. Analogies with other territoria recorded in Moesia Inferior, to reference only those cases just nearby: territorium Aegyssense (AE 2004, 1281), territorium Troesmense (ISM V 135 = AE 1980, 818), territorium Capidavense (CIL III 12491 = ILS 7181 = ISM V 77), cf. MATEI-POPESCU 2010a, 61-67. Starting from the premise that the stamped pottery building materials with the sings of certain troops were exclusively used for the construction of military buildings, the extension of military territories was specified by the survey of such type finds (DORUŢIU-BOILĂ 1972, 48).

<sup>5</sup> SANIE (1981, 75-111) located the first troops stationed there on the promontory of Tirighina, later delimiting three sides of a larger Roman fortification (SANIE 1981, 230, Fig. 58.2). The idea of the existence of a fort larger than the promontory of Tirighina, enclosing within its precinct a *castellum* or possibly a *praetorium*, was expressed by S. Sanie (SANIE 1981, 76-79) and taken over by several authors. Oversights include both the chronology of the two supposed fortifications: the fort, respectively the *castellum*, as well as the way they were located and how the fortifications, the civil settlement and the cemetery functioned (PETCULESCU, 1982, 252-252). The small promontory at Tirighina could not accommodate a Roman fortification that would have garrisoned too many soldiers. The place could have served at most as observation and/or signalling point. Two inscriptions dated under the reigns of Trajan and Hadrian were interpreted in general as evidencing the inauguration of buildings inside the Roman fortification (CIL III 777 = ISM V 292; ISM V 293; CROITORU 2004, 90).

- <sup>6</sup> PÂRVAN 1913, 111, Fig. 9.
- <sup>7</sup> ŢENTEA 2007, 22-221.
- The location of the fortifications on the Danube should not be judged only by their military strategy value, but also by port development conditions, as the river was firstly a supply route. The significance of the Roman fortification

examination of the mentioned archaeological research, we believe that the archaeological finds in Barboşi and "Dunărea quarter" area belong to the same site, as the distance between the barrows in the necropolis at Barboşi<sup>9</sup> and those in "Dunărea"<sup>10</sup> quarter is of approximately 700 meters. The comparison with the extension of similar necropoles in the neighbouring area (*Noviodunum*, *Carsium* or *Histria*) pleads for taking into account of a single necropolis<sup>11</sup>.

The overview of the partial distribution of certain buildings and some infrastructure elements, respectively of the necropolis at Barboşi, was better outlined by corroborating our own archaeological research with those obtained from the aerial photographs taken during WWII<sup>12</sup>. Later, we undertook large scale field walks, whose results were corroborated with the survey of all funerary finds in the area delimited by the Traian-Tulucești vallum and its adjacent area. Thus, we attempted to delimit the alignment of the necropolis / necropoles operational in the Roman period<sup>13</sup>. Therefore, the Roman necropolis was rather large, since the area investigated in the northern part of the fort at Barboşi as well as the graves mapped within the current territory of the city of Galați, belonged to the same necropolis. The distribution area of the barrows surveyed in the area is considerable, having different orientation than the approximately east-west oriented Roman road. It is noteworthy that most barrows belong to different chronological periods<sup>14</sup>.

In what the Roman necropolis is concerned, a marble sarcophagus mentioning the name *Alphenus Modestus*, discovered near the promontory at Tirighina<sup>15</sup> is noteworthy.

works should, thus, be argued based on understanding the communication system (TENTEA 2013, 148). Epigraphic records document the early presence of classis flavia moesica (MATEI-POPESCU 2010, 29, 245-246) and significantly later of the land units, which at the beginning were designed to ensure the safety of transports on the Danube. The tile stamps recorded on the Danube sector corresponding to the province of Moesia Inferior evidence transport and control activities carried out mainly by classis Flavia Moesica (the action range was likely as early as its set up the Dobroudja sector of the Danube: Troesmis, Barboşi, Dinogetia, Noviodunum, Cartal-Orlovka (Aliobrix?) - ISM V 217, 241, 263, 283) and the fleet of I Italica (SARNOWSKI/TRYNKOWSKI 1986, 536-541). This legion's involvement in port and Danube patrol activities was so well structured that even after the departure of legion V Macedonica from Troesmis, part of its activities were assumed by strengths of I Italica and not XI Claudia, as one would be tempted to believe (the activity of legion XI Claudia seems to have been rather oriented to Tomis and as a result, to the Black Sea area, from where also likely the title of Pontica, used as cognomen of the legion - MATEI-POPESCU 2010, 136. After the legion stationed at Troesmis was moved to Dacia, the command of the vexillations displaced to the north of the Black Sea was assigned to the angusticlavii tribunes in legion I Italica - MATEI-POPESCU 2010, 278-279). The diffusion of the pottery building material bearing the stamp of legion I Italica in many sites along the lower course of the Danube is explained by the fact this legion was provided with its own naval squadrons (navalia legionis), which facilitated movement between the fort at Novae and the ports under its control. This would explain the many stamps where the legion name is figured in a ship-shaped cartridge (SARNOWSKI/TRYNKOWSKI 1986, 536, 540).

- The phrase belongs to M. Brudiu (1998). For the research results: BRUDIU 1976, 85-96; BRUDIU 1980, 314-320; BRUDIU 1981, 59-72; BRUDIU 1998, 210, Fig. 1. Our research ŢENTEA/CLEŞIU 2006, Fig. 19.2. More recent research JUGĂNARU et alii 2011, 61-76.
- <sup>10</sup> PÂRVAN 1913, 19, Fig. 9.
- <sup>11</sup> BRUDIU 1998, 210, Fig. 1; ŢENTEA/CLEŞIU 2006, Fig. 19.1.
- <sup>12</sup> ŢENTEA, CLEŞIU 2006, 52-53; ŢENTEA 2007.
- <sup>13</sup> ŢENTEA/OLTEAN 2009, Pl. 3, 4; OLTEAN 2013, 160, Fig. 9.5.
- <sup>14</sup> ŢENTEA/RAŢIU 2015.
- $^{15}\;$  BRUDIU 2003, 59-62 (no. 258), 171, Fig. 16, 175, Fig. 20, 176, Fig. 21; TENTEA/OLTEAN 2009, 1515–1524.

## **Studies**

At an appreciable distance eastwards, in Dunărea quarter, a tomb datable to the  $4^{th}$  century  $AD^{16}$  was found. The socalled "mithraic" 17 sarcophagus was discovered by chance in 1867 also within the territory of Galați city, on Lozoveni Street, on the northward road. These Roman funerary finds could not lie aligned anywhere else but along a main access road or just nearby such a road<sup>18</sup>.

Taking into account this criterion and the way the Roman necropolis spread, the course of the Roman road significantly deviates from the north-east direction, reaching south Brates Lake. Under such circumstances, the hypothesis according to which this road would have made possible the crossing of the Danube via a ford nearby the confluence of the Siret and Danube rivers is no longer true. It is hard to believe that a ford existed in this area of the Danube.

The relevant detail for the discussion herein is the representation in the ancient and modern cartography of the lower course of the Danube. It appears like an approximately linear projection, slightly oblique to the river mouth, while depiction differences between Tabula Peutingeriana and some maps made even during the 18th century19 are not significant from this detail point of view. This depiction manner, rather far-off the geographical field realities, lasted until the first half of the  $19^{\text{th}}$  century, around the Crimean War and even the Russo-Turkish Wars. At that time, the north of the Black Sea and the Danube mouths start being accurately mapped, which leads to proper corrections in the corresponding rendering on maps of the Danube curvature in the Galați area<sup>20</sup>.

Among the cartographic data provided by a military map, pinpointing the location of the Russian and Turkish troops around 22<sup>nd</sup> June 1877, there may be noted the route of a road passing left of the Danube, by the south of Brates lake then running to the east (Pl. 3.5). The same detail may be noted on an Austrian map made in 1910 (Pl. 3.6). Above lake was linked to the Danube by a narrow channel, fed by only the western branch of Prut River. During the modern period, on the land side situated south the lake a road ran on a west-east direction to the current place of Reni.

Regardless of whether or not an alleged road to Tyras existed, a hypothesis supported by Tocilescu, yet which Pârvan doubted<sup>21</sup>, it is very likely that in antiquity a functional road reached north Noviodunum, where the river could have been crossed by a ford<sup>22</sup>.

**2.** At the other end of the hypothetical road discussed herein lies the fort at Bretcu. The discovery of a large number of amphorae during the archaeological research conducted there was related by N. Gudea to its location on the trading road Barboși - Poiana - pass Angustia - Brețcu, thus, also indicating their geographical origin in the Black Sea area<sup>23</sup>.

The idea was welcomed by M. Brudiu when discussing the Roman building structures identified at the confluence of the rivers Siret and Danube rivers<sup>24</sup>. Until the completion of the detailed analysis of these finds and the establishment of their origin, we call for caution, like Alexandru Popa, in interpreting the relevance of the amphorae discovered at Bretcu, since army supply was influenced by many other factors beside the location of the respective fort in the vicinity of a hypothetical commercial route<sup>25</sup>.

3. At the time when the Romans controlled the trading activities in the east of the sub-Carpathian area, one should take into account the fact that commercial transports were mainly carried on the navigable routes of rivers due to low costs<sup>26</sup>. The commercial transport commonly took place on Siret River, as noted from the study of imports in the three settlements on Siret River bank, specifically Răcătău, Brad and Poiana<sup>27</sup>. In the current state of research, one may argue that after these centres ceased to operate, during the  $2^{\rm nd}$  -  $3^{\rm rd}$  centuries AD the distribution of the Roman imports is more pronounced near Prut river basin, to refer only to the area in the proximity of Dacia<sup>28</sup>. Interestingly enough, imports diffusion areas were mainly recorded in sites lying north of Poiana. Thus, the distribution of such goods should be connected with river transport rather than the land diffusion imagined more than one century ago by Vasile Pârvan<sup>29</sup>.

If in the case of the site at Barbosi, we may broadly agree that phrases like "bridgehead" or the single territorium left of the Danube are not peculiar, as precisely nearby, there are other sufficiently clear analogies, the same may be applied with the interpretation of the alleged Roman road crossing south of Moldova. Such supposition should no longer be granted a historiographical value greater, we believe, than the reality itself.

## List of illustrations

- **Pl. 1.1.** Route of the Roman road from Moldova de Jos (after PÂRVAN 1913, 118, Fig. 13).
- Pl. 1.2. The Russo-Turkish War -Caput Bovis and the junction of the Sereth with the Danube: The Graphic. An Illustrated Weekly Newspaper, Saturday, May 19, 1877.
- Pl. 2.3. Plan of the Roman fortification and necropolis at Barboși (after PÂRVAN 1913, 111, Fig. 9).
- Pl. 2.4. Plan of the Roman fortifications and necropolis at Barboși, including the research in Dunărea quarter, Galați (after ȚENTEA 2007).
- **Pl. 3.5.** Military map showing the distribution of the Russian and Turkish troops - Crossing at Galatzi - June 22<sup>nd,</sup> 1877.
- Pl. 3.6. Austrian map (1910) redesigned in Stereo 70, scale 46\_45 -http://www.geo-spatial.org/download/harileaustriece-1910-reproiectate-in-stereo70, http://lazarus.

was established based on the inscriptions on the milestones - Panaite 2015 589, notes 8-9.

PÂRVAN 1913, 118, Fig. 13; ISM V 300.

BURDIU 1976, 85-96.

PĂLTĂNEA 1972, 383-385.

<sup>19</sup> For a complete view on the funerary finds in the area defined by the Traian-Tulucești vallum and its adjacent area, see ȚENTEA/RAȚIU 2015.

ŢENTEA 2013, Pl. I/3, II/1-3.

ȚENTEA 2013, 148, Pl. I.3, II.

<sup>&</sup>lt;sup>22</sup> PÂRVAN 1913, 120.

There, the Roman road built to the right of the Danube joined the central road, crossing Dobrudja from north to south, respectively from Noviodunum / Aegyssus to Marcianopolis, crossing Tropaeum Traiani, Medgidia and Ulmetum. This road was not mentioned on ancient itineraries, yet its route

GUDEA 1980, 301-306.

<sup>&</sup>lt;sup>25</sup> BRUDIU 1998.

POPA 2015a, 832, note 4.

POPA 2015, 183, note 1594.

POPESCU 2013, 94, Map 12.

POPA 2011, 214, Fig.10, 218, Fig. 13; POPA 2015, Taf. 11-18.

elte.hu/hun/digkonyv/topo/3felmeres.htm

Pl. 4.7. – Map of the archaeological finds at Barboşi – Galați area (after GOSTAR 1962, 506, fig.1).

Pl. 4.8. - Roman Roads in Moesia inferior (after PANAITE 2015, Fig. 3).

**Pl. 4.9.** - Roman Roads in Moesia inferior – processed detail (after PANAITE 2015, Fig. 3).

#### REFERENCES

## **BURDIU 1976**

Brudiu, M., Un cavou roman descoperit la Galați, Studii și Cercetări de Istorie Veche și Arheologie 27, 1, 85-96.

#### **BURDIU 1980**

Brudiu, M., Săpăturile de salvare din castellum de pământ (sec. II – III e.n.), Materiale și Cercetări Arheologice 14, 314-320. BRUDIU 1998

Brudiu M., Drumul roman prin Moldova de Jos între intuiție și realitățile arheologice, *Pontica* 31, 1988, 217-225.

## BURDIU 2003

Brudiu, M., Lumea de sub tumuli din sudul Moldovei. De la indo-europeni la turanicii târzii - mărturii arheologice (Bucharest: Printech).

## **CROITORU 2004**

Croitoru, C., Fortificațiile liniare romane în stânga Dunării de Jos (secolele I-IV p.Chr.) (I) (Galaţi: Istros).

## DORUŢIU-BOILĂ 1972

Doruțiu-Boilă, Em., Teritoriul militar al legiunii V Macedonica la Dunărea de Jos, Studii și Cercetări de Istorie Veche și Arheologie 23, 1, 55-58.

#### GOSTAR 1962

Gostar, N., Săpăturile și sondajele de la Şendreni-Barboși, Materiale și Cercetări Arheologice 8, 505-512.

## **GUDEA 1980**

Gudea, N., Castrul roman de la Breţcu. Încercare de monografie, Acta Musei Porolissensis 4, 255-365.

## JUGANARU et alii 2011

Jugănaru, G./Topoleanu, FL./Adamescu, A. I./Parnic V. A., Galați - Cartierul Dunărea. Raport de cercetare arheologică preventivă - 2011 / Galați - Dunărea District. Report of Preventive Archaeological Research, Danubius 30, 61-76.

## MATEI-POPESCU 2010

Matei-Popescu, Fl., The Roman Army in Moesia Inferior (Bucharest: Conphis).

## MATEI-POPESCU 2010A

Matei-Popescu, Fl., Castellum Abritanorum, Studia Antiqua et Archaeologica 16, 61-67.

## OLTEAN 2013

Oltean, I. A., A Lost Archaeological Landscape on the Lower Danube Roman Limes: The Contribution of Second World War Aerial Photographs. In: Hanson, W. S./Oltean, I. A. (eds.), Archaeology from Historical Aerial and Satellite Archives (New York, London: Springer), 147-164.

## PANAITE 2015

Panaite, A., Roman Roads in Moesia Inferior. Archaeological and Epigraphic Evidence. In: Vagalinski, L./ Sharankov N. (eds.), Proceedings of the 22<sup>nd</sup> International Congress of Roman Frontier Studies, Ruse, Bulgaria, September 2012 (Sofia: National Archaeological Institute with Museum), 593-600.

## PĂLTĂNEA 1972

Păltănea, P., Informații arhivistice despre un sarcofag

roman de la Galați, Arheologia Moldovei 7, 383-385

## PÂRVAN 1913

Pârvan, V., Castrul dela Poiana și drumul roman prin Moldova de Jos, Academia Română, Memoriile Secțiunii Istorice II. 36/4, 1-38 (14-27).

## PETCULESCU 1982

Petculescu, L., Despre cronologia fortificațiilor romane de la Barboşi, *Pontica* 15, 249-253.

## POPA 2011

Popa, Al., "Importuri" provincial-romane și romanizare în hinterlandul provinciilor romane Dacia și Moesia Inferior. In: Rubel, Al. (ed.), Romanizarea. Impunere și adeziune în Imperiul Roman (Iași: Publishing House of the Al. I. Cuza University), 201-221.

#### POPA 2015

Popa, Al., Untersuchungen zu den römisch-barbarischen Kontakten östlich der römischen Provinz Dacia (Antiquitas 3, 47) (Bonn: Dr. Rudolf Habelt).

## POPA 2015a

Popa, Al., Interdisziplinäre Forschungen im Auxiliarkastell von Breţcu im süd-östlichen Siebenbürgen. In: Vagalinski, L./ Sharankov, N. (eds.), Proceedings of the 22nd International Congress of Roman Frontier Studies, Ruse, Bulgaria, September 2012 (Sofia: National Archaeological Institute with Museum), 829-838.

## POPESCU 2013

Popescu, M. C., Hellenistic and Roman Pottery in pre-Roman Dacia: (2nd century B.C.-1st century A.D.) (Bucharest: A.R.A.). **SANIE 1981** 

> Sanie, S., Civilizația romană de la est de Carpați și romanitatea de pe teritoriul Moldovei, (Iași: Junimea).

## SARNOWSKI/TRYNKOWSKI 1986

Sarnowski, T./Trynkowski, J., Legio I Italica-Liburna-Danuvius. In: Studien zu den Militärgrenzen Roms III. Akten des 13. Internationalen Limeskongresses Aalen 1983 (Stuttgart), 536–541.

## SĂULESCU 1991

Săulescu, Gh., Descrierea istorico-geografică a cetăței Caput Bovis (Capul Boului sau Ghertina) a cărei ruine se află în apropierea Galațiului, ed. 2 (Iași: Junimea).

## ŢENTEA/CLEŞIU 2006

Țentea, O./Cleșiu, S., Fortificația și necropola romană de la Galați, cartier "Dunărea". Raport arheologic, Cercetări Arheologice 13, 39-88.

## **ȚENTEA 2007**

Țentea, O., The Roman necropolis at Barboși, Istros 14, 217-225.

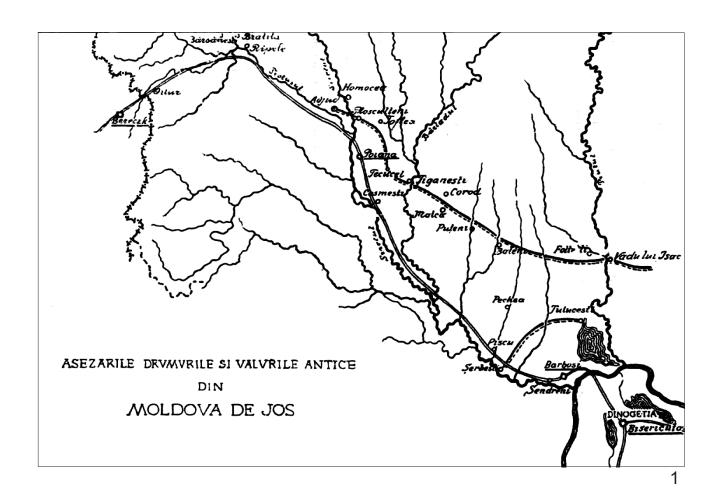
## **TENTEA/OLTEAN 2009**


Țentea, O./Oltean, I. A., The Lower Danube Roman Limes at Galați (Romania). Recent results from excavation and aerial photographic interpretation. In: Morillo, A./Hanel, N./Martín, E. (eds.) Limes XX: Proceedings of the XXth International Congress of Roman Frontier Studies. Papers from the 20th Limes conference, held in Léon, Spain, 2006 (Madrid: Polifemo), 1515-1524.

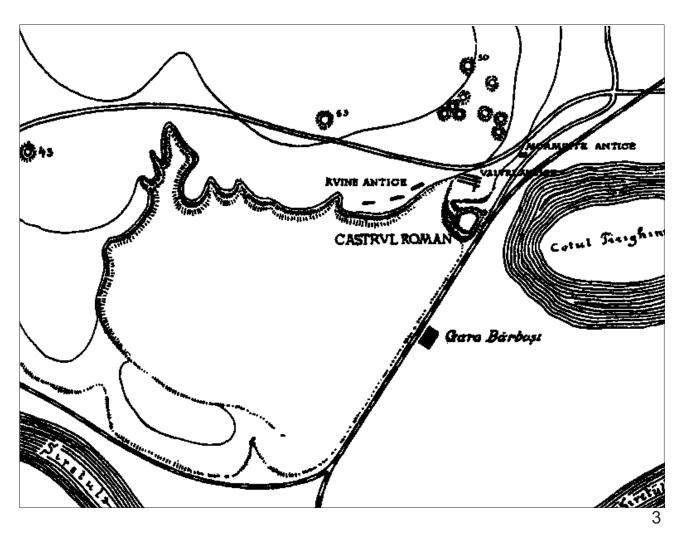
## ŢENTEA/RAŢIU 2015

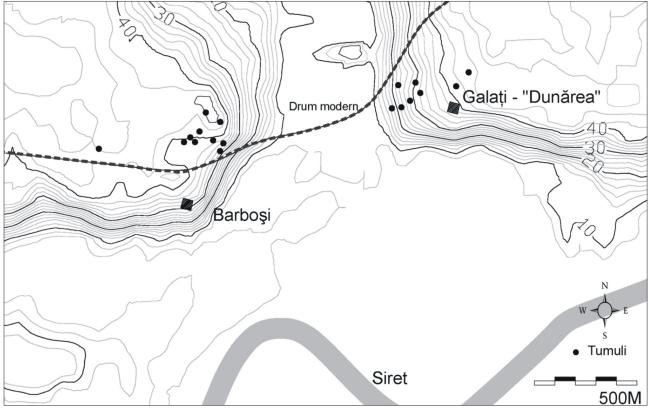
Tentea, O./ Rațiu Al., Repertoriul peisajului funerar din zona confluenței Siretului cu Dunărea, Cercetări arheologice 22.

# Studies



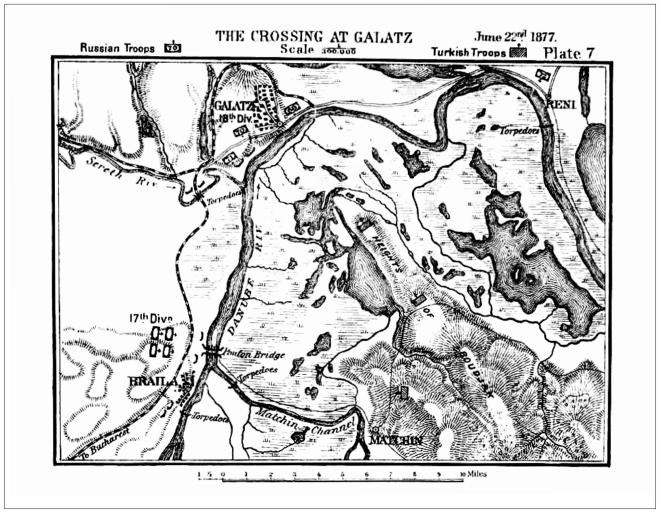


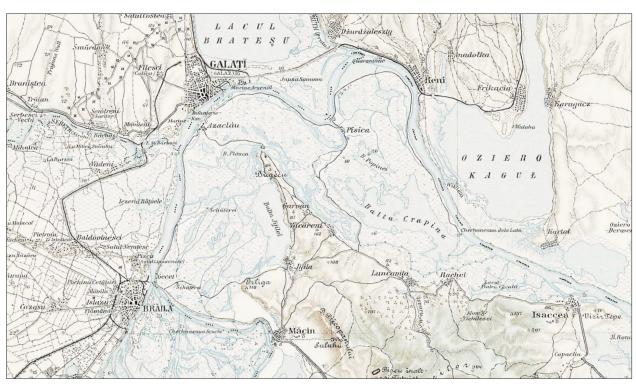


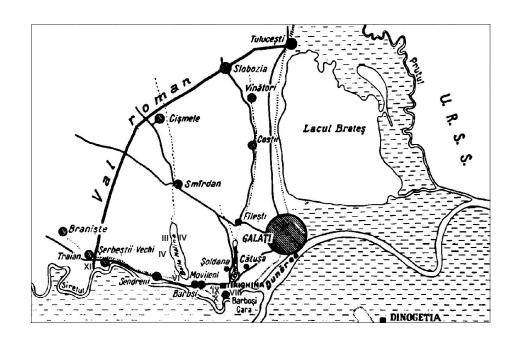


4

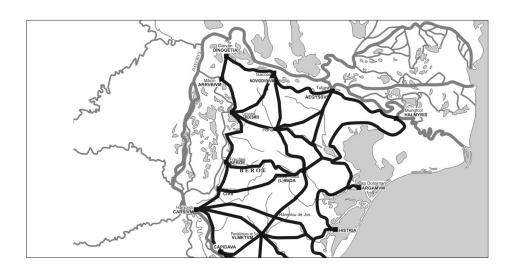
# Studies



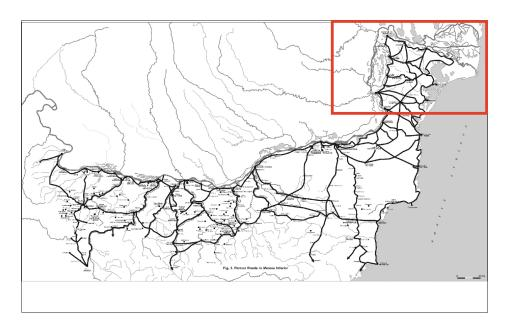




7



8



9